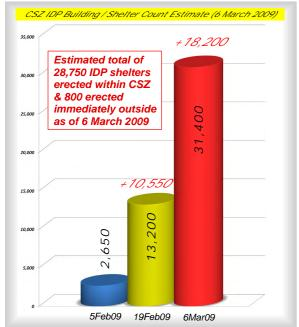
IDP SHELTER ASSESSMENT FOR CIVILIAN SAFETY ZONE (CSZ) - MULATTIVU DISTRICT, SRI LANKA

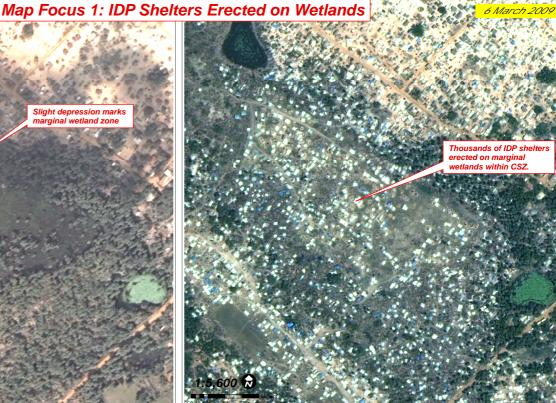
23 MARCH 2009 - MAP VERSION 1.0 - UNOSAT-2009-000014-LKA

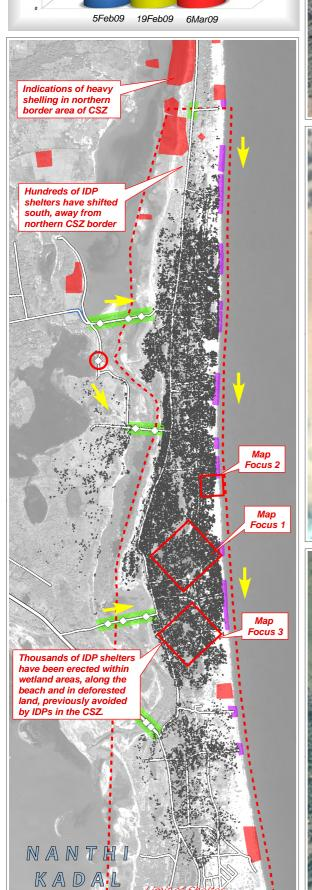
A satellite-derived estimate based on automatic total increase of over 28,750 from 5 February 2009. the available land for shelter placement has flooding, along the beach within 200m of the detection methods, indicates there are Note that the satellite imagery from 6 March 2009 did decreased, forcing thousands of IDPs arriving in late coastline as well as on deforested land, recently approximately 31,400 buildings / shelters within the not cover the southern portion of the CSZ and thus February and early March to locate their tents on cleared for new settlement. Analysis was done with CSZ and approximately 800 additional shelters the total shelter count is likely to be higher. The marginal lands previously avoided by earlier IDP WorldViev-1 satellite imagery from 6 March 2009. This is an increase of approximately 18,200 from fixed buildings, and not tent shelters associated with focus maps illustrate below, thousands of IDP This is an initial assessment and has not been the count estimate of 13,200 on 19 February, and a IDP presence. Because of this rapid influx of IDPs, shelters have been erected in wetland areas prone to verified in the field.





















Map Legend

② 1:25,000

Building / IDP Tent

..... Bridge (Culvert) Road / Bridge Obstacle

⊃ Primary Road Secondary Road



Civilian Safe Zone (CSZ)

Damage Sites

IDP Transit



General shift of IDP shelters between 19 Feb & 6 Mar 2009

Small Vessel Beach

Vehicle Concentrations

. WorldView & QuickBird 5, 18-19 Feb09 / 6 Mar09 Date . Resolution 0.5m / 0.6mo.5m / o.6m NextView / DigitalGlobe 2009 US Dept. of State (HIU) Copyright Analysis UNOSAT . 23 March 2009 Vectorized by UNOSAT . UTM Zone 44 North Productio Projection

WGS-84



The depiction and use of boundaries, geographic names and related data shown here are not warranted names and related data snown here are not warranted to be error-free nor do they imply official endorsement or acceptance by the United Nations. UNOSAT is a program of the United Nations Institute for Training and Research (UNITAR), providing satellite imagery & related geographic information, research and analysis to UN humanitarian & development agencies & their implementing partners

Contact Information: info@unosat.org 24/7 Hotline: +41 76 487 4998 www.unosat.org